

DRIVING DIRECTIONS

- A. STARTING IN HARLINGEN TX.
- B. GO SOUTH ON HIGHWAY 69
- C. TURN EAST ONTO HIGHWAY 100
- D. TO SOUTH PADRE ISLAND
- E. TURN NORTH ON PADRE BLVD
- F. PROCEED TO 6800 PADRE BLVD

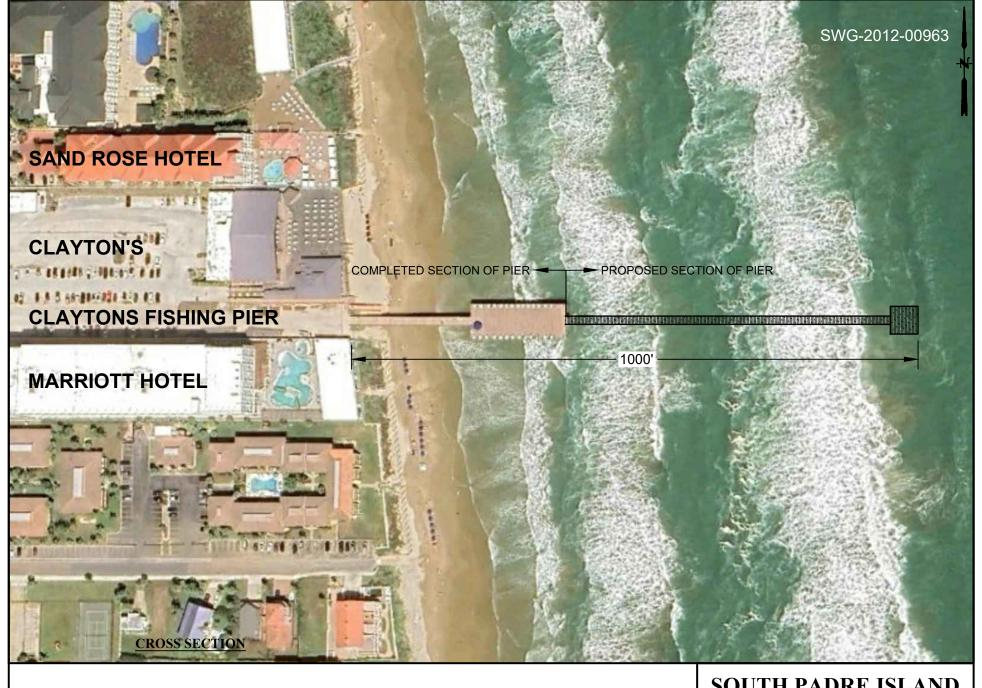
LOCATION MAP TO PIER

Sheet 1 of 4

SOUTH PADRE ISLAND

FISHING PIER

6800 PADRE BLVD. SOUTH PADRE ISLAND, TX



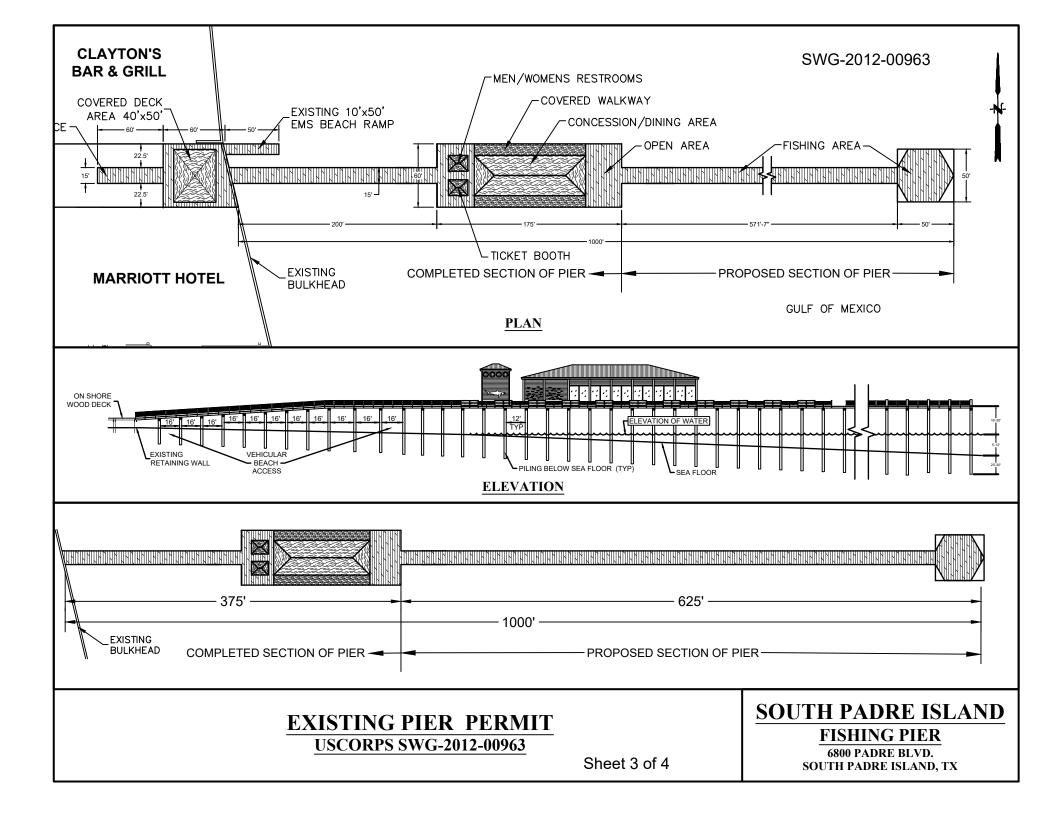
AERIAL VIEW OF PIER USCORPS SWG-2012-00963

Sheet 2 of 4

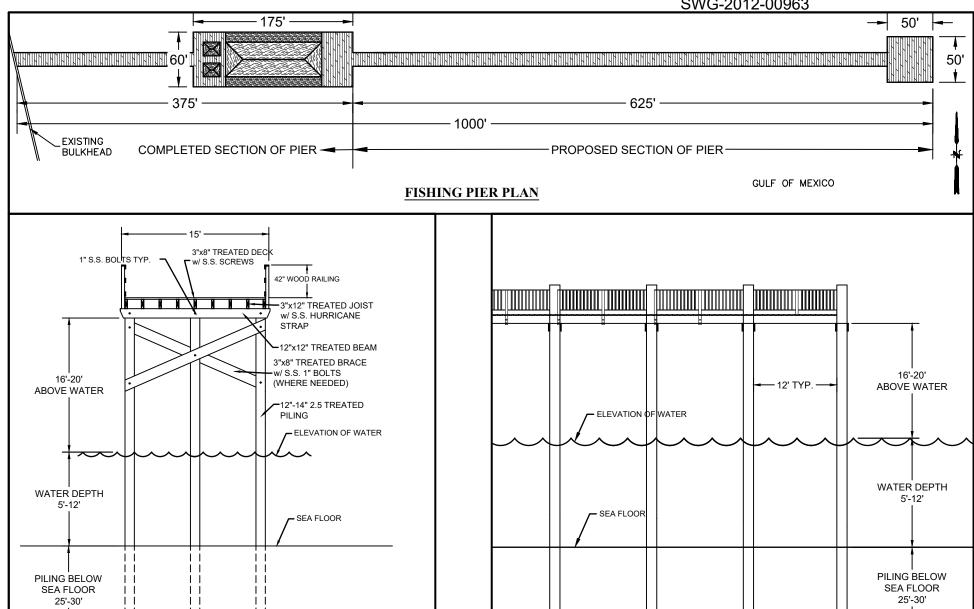
SOUTH PADRE ISLAND

FISHING PIER

6800 PADRE BLVD. SOUTH PADRE ISLAND, TX



SWG-2012-00963



NOTES

- WOOD PILING DIA.: 12"-14"
- LENGTH OF PILING: 60'
- **DEPTH OF PILING BELOW GRADE: 25'-30'**
- NUMBER OF WOOD PILINGS TO BE INSTALLED: 187
- PILES DRIVEN BY WATER JET, VIBRATION AND DROP HAMMER

CROSS SECTION

PROPOSED PIER EXTENSION

USCORPS SWG-2012-00963

Sheet 4 of 4

ELEVATION

SOUTH PADRE ISLAND

FISHING PIER

6800 PADRE BLVD. SOUTH PADRE ISLAND, TX